Sonoma County Climate Resilient Lands Strategy

74

101

111

Overview and critical concepts

PREPARED FOR THE COUNTY OF SONOMA JUNE 2022: DRAFT FOR PUBLIC COMMENT

....



The Sonoma County Climate Resilient Lands Strategy was directed and funded by the County of Sonoma Climate Action and Resiliency Division and the Sonoma County Agricultural Preservation and Open Space District.

We gratefully acknowledge the considerable time and expertise contributed by members of the project's Technical Advisory Committee and Implementation Advisory Group, our Tribal Partners, participants in focus groups, and the individuals and organizations who met with us over the course of this effort.

This is a living strategy ,and we look forward with hope for our collective stewardship of this remarkable place we share and call home.

Photo Credits

Photos featured in this strategy are attributable to the County of Sonoma or Sonoma County Ag + Open Space, unless otherwise stated, including: Header photo for the Sonoma-Mendocino Mixed Forest. Credit: Roy Luck / Flickr

This strategy was prepared by Eastern Research Group, Inc. (ERG) in 2022.



Table of Contents

Executive Summary	1
STRATEGY OVERVIEW	1
DEFINING RESILIENCE IN SONOMA COUNTY	1
CLIMATE HAZARDS	2
CLIMATE-RESILIENT LANDS AND ECOREGIONS	3
LANDSCAPE- AND WATERSHED-SCALE PROJECT RECOMMENDATIONS	5
ORGANIZATION OF THE LANDS STRATEGY	6
I. Strategy Overview	7
II. Opportunities to Strengthen Resilience	8
III. Lands Strategy Project Team and Engagement Approach	9
IV. Strategy Objectives and Defining Resilience in Sonoma County	10
CLIMATE RESILIENT LANDS DEFINITION	10
CLIMATE RESILIENT LANDS OBJECTIVES	11
V. Existing Efforts and Plan Alignment	12
V. Existing Efforts and Plan Alignment VI. Engagement Process	
	14
VI. Engagement Process	14 15
VI. Engagement Process ENGAGEMENT PHILOSOPHY	14 15 15
VI. Engagement Process ENGAGEMENT PHILOSOPHY EXISTING ENGAGEMENT EFFORTS	14 15 15 16
VI. Engagement Process ENGAGEMENT PHILOSOPHY EXISTING ENGAGEMENT EFFORTS VITAL LANDS INITIATIVE ENGAGEMENT	14 15 15 16 17
VI. Engagement Process ENGAGEMENT PHILOSOPHY EXISTING ENGAGEMENT EFFORTS VITAL LANDS INITIATIVE ENGAGEMENT OTHER COUNTY OF SONOMA ENGAGEMENT EFFORTS	14 15 15 16 17 17
VI. Engagement Process ENGAGEMENT PHILOSOPHY EXISTING ENGAGEMENT EFFORTS VITAL LANDS INITIATIVE ENGAGEMENT OTHER COUNTY OF SONOMA ENGAGEMENT EFFORTS TECHNICAL ADVISORY COMMITTEE	 14 15 16 17 17 18
VI. Engagement Process ENGAGEMENT PHILOSOPHY EXISTING ENGAGEMENT EFFORTS VITAL LANDS INITIATIVE ENGAGEMENT OTHER COUNTY OF SONOMA ENGAGEMENT EFFORTS TECHNICAL ADVISORY COMMITTEE IMPLEMENTATION ADVISORY GROUP	 14 15 16 17 17 18 20
VI. Engagement Process ENGAGEMENT PHILOSOPHY EXISTING ENGAGEMENT EFFORTS VITAL LANDS INITIATIVE ENGAGEMENT OTHER COUNTY OF SONOMA ENGAGEMENT EFFORTS TECHNICAL ADVISORY COMMITTEE IMPLEMENTATION ADVISORY GROUP TRIBAL ENGAGEMENT	 14 15 16 17 17 18 20 21
VI. Engagement Process ENGAGEMENT PHILOSOPHY EXISTING ENGAGEMENT EFFORTS VITAL LANDS INITIATIVE ENGAGEMENT OTHER COUNTY OF SONOMA ENGAGEMENT EFFORTS TECHNICAL ADVISORY COMMITTEE IMPLEMENTATION ADVISORY GROUP TRIBAL ENGAGEMENT ADDITIONAL STAKEHOLDER ENGAGEMENT	 14 15 16 17 17 18 20 21 22

Executive Summary

Strategy Overview

Sonoma County, comprising over 1.1 million acres (1,500 square miles) and with a population of approximately 488,000 people, hosts a diverse landscape with coastal geography, varied topography, and a range of microclimates. Collectively, the landscape supports an array of ecological zones, plant and animal species, working lands, waters, and communities (Ag + Open Space, 2021a). Sonoma's natural and working lands provide benefits that support the county's social, ecological, and economic health. These natural and working lands, however, are vulnerable to increasingly dramatic and rapid climate changes. To strengthen climate resilience of natural



Aerial View of Sonoma County.

and working lands throughout Sonoma, the County of Sonoma (also referred to as "the County") has worked with partners and stakeholders throughout the county to develop this bold and critical Climate-Resilient Lands Strategy ("Lands Strategy"), which aims to address the following objectives:

- Conserve, manage, and restore as much of the county as possible across public, private, natural, developed, and agricultural lands.
- Focus early actions on areas with the greatest potential for carbon sequestration, climate risk reduction, and biodiversity enhancement.
- Provide a forum for coordinated action on climate resilience in Sonoma County.
- Reduce fragmentation of the natural lands system by adding to conserved spaces, increasing connections and corridors, and working with private landowners to develop shared management strategies.
- Partner with Native American tribes within Sonoma County to advance traditional ecological knowledge and preserve tribal cultural resources and tribal cultural properties.
- Identify funding and financing strategies from the county, state, and federal governments, as well as private funding sources, to advance this innovative and bold plan. Identify new concepts for funding and financing sources as well.
- Prioritize equity and climate justice approaches that are measurable and clear.

Defining Resilience in Sonoma County

Through this Lands Strategy, the County is working to build resilience into its natural and working landscapes, which encompass a diverse array of public and private uplands, soils, forests, chaparral, rangelands, coastal areas (including estuaries and oceans), riparian habitat, urban green spaces, wetlands, farms, and vineyards. A resilient landscape system can:

- 1. Adapt and offer protection to ecosystems and communities from extreme events and increasing climate risks.
- 2. **Provide critical ecological, economic, and social functions and benefits**—such as habitat for native species, improved agricultural production, methane reduction, carbon sequestration, clean water and air, food access and security, and more—to the county's human, built, and natural communities and systems.

- 3. **Reduce risk** to the county's natural, human, and built communities, with a priority on underserved and under-resourced communities.
- 4. Promote equitable distribution of benefits to the county's residents, with a focus on underserved and under-resourced communities.



Wildflowers at Cooley Ranch in Sonoma County.

To promote continued resilience of the natural and working lands system, the County will work with communities and public and private landowners to ensure that there are adequate financial and personnel resources, institutional capacity, and infrastructure for sustainable management and maintenance of the landscape system over time. Collectively, the natural and working lands of Sonoma County will serve as an adaptable and redundant (i.e., replicates the same land types, species, or features) system that is integrated into the county's water, mobility, housing, and public health systems and institutions to provide resilience, sustainability, and capacity over the next century and beyond.

Climate Hazards

A variety of hazards could impact Sonoma's natural and working lands, and the County and its partners must consider these hazards in determining actions to strengthen resilience. The Lands Strategy provides details on historical and projected impacts of the following climate hazards:



Warming climate. Temperatures within Sonoma County are expected to increase by nearly 5 degrees Fahrenheit by the 2060s (U.S. Federal Government, 2021), with an increasing number of high-heat days with temperatures over 93 degrees Fahrenheit. Increased temperatures could result in desiccated plants and soils, increased likelihood of drought, and the creation of

major public health concerns, especially among vulnerable populations.



Changing rainfall patterns and flooding. While rainfall projections vary regarding estimated annual precipitation for Sonoma County, projections concur that the timing and amount of rain that falls during individual events will change. Although rain can be beneficial, the predicted increase in intensity and volatility of these events can turn a much-needed

rainstorm into a hazardous event due to concerns such as flooding, erosion, landslides, crop damage or loss, property damage or loss, and damage to roadways.



Drought. Although drought is a recurring feature of California's lands, climate change has led to more frequent, intense, and prolonged droughts in California and Sonoma County. These conditions will continue in the coming decades. Prolonged drought can make ecosystems vulnerable to pests and non-native species, impact water quality and ecosystem function, and increase wildfire risk (North Coast Resource Partnership, 2020). During droughts, ranchers may also struggle with providing adequate food or grazing land for their animals, and farmers' water supplies may be limited or

reduced.

Wildfire. A combination of historical fire suppression, prolonged periods of extreme drought, and increasing temperatures have led to increased frequency and severity of wildfires. Within Sonoma County, changes in land use and development—including development in the wildlandurban interface and low-density development patterns—have led to loss of life, property, and infrastructure due to fire. The potential for increased fires could reduce the ability of Sonoma County's natural and working lands to buffer climate impacts, store carbon, and provide ecological and economic benefits.



Sea level rise and coastal storms. Sea level rise, storms, and erosion are already impacting Sonoma's Pacific-side and Bayside habitats and communities. As seas rise, Sonoma County communities along the Pacific coast and San Francisco Bay shoreline will face damaging effects from El Niño–driven storm events combined with high tides and large waves. Without

adaptation, homes, critical infrastructure, agricultural lands, tourist destinations, and important coastal habitat will be lost to flooding, permanent inundation, and erosion (Griggs, 2021). Additional impacts that could occur from sea level rise include landslides, migration of saline water farther upstream, groundwater rise and salinity intrusion, and limited shoreline access.

Climate-Resilient Lands and Ecoregions

RESILIENT LAND TYPES

The natural and working lands that are the focus of the Lands Strategy include many natural and agricultural land cover types. The Lands Strategy details eight specific land types that constitute the natural and working lands of the county. Table 1 below summarizes these land types.

Table 1. Land types.

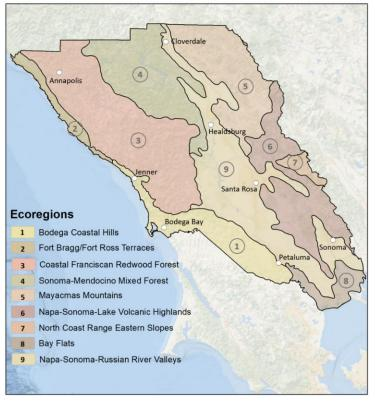
Land Type	Description
Forests	Composing 50% of the county and covering approximately 525,000 acres, the forests of Sonoma County contain oak woodland, coast redwood, Douglas fir, and mixed hardwoods. Forest communities are critical in building climate resilience and ecological and community health and can also play an important role in sequestration of atmospheric carbon. The forests are, however, at significant risk to climate-related changes including drought, warmer temperatures, and reduced precipitation, which are predicted to drive increasing intensity and frequency of wildfires and species range shifts.
Agricultural Lands: Croplands, Vineyards, and Grazing Lands	The 227,000 acres of agricultural lands (22% of lands) in Sonoma County are a cornerstone of the heritage and local economy of the region and an important element of a dynamic and diverse landscape. The vast rangelands support numerous agricultural industries, including meat and dairy farming, while preserving large tracts of land that provide habitat and movement corridors for a range of native species. The local farms, ranches, and vineyards that produce food as well as fiber and plant materials constitute an industry that generates approximately \$1 billion dollars annually, with vineyards alone being responsible for half this amount.
Aquatic Ecosystems: Wetlands and Riparian Streams and Corridors	Wetlands in Sonoma County constitute about 52,500 acres (5% of lands); additionally, Sonoma County also has riparian streams and corridors that have maintained some of their natural characteristics in spite of climate change and human intervention. Sonoma County's wetlands provide enormous benefits in terms of biodiversity, water quality, carbon sequestration, and flood protection. These wetlands also serve as key stops on the Pacific flyway and, as such, support incredible bird biodiversity. Benefits provided by a healthy riparian corridor include biodiversity, recreation areas, nutrient cycling, cool microclimates, reduced peak flows, flood risk reduction, and disrupted spread of wildfire (U.S. Forest Service, n.d.). These services are especially important in the context of a changing climate.
Grasslands	Grasslands cover about 264,000 acres (25% of lands) of Sonoma County, and non-native grasses dominate most of this landscape. Some land managers, however, are working to bring back native grasses, which have deeper roots and provide more ecological and climate benefits. Grasslands have the potential to provide grazing land, open spaces, habitat, preservation, and water capture. Although Sonoma's grasslands have been significantly impacted by human activity, adjacent land use, and land management practices, they can increase carbon sequestration potential while also reducing risk from flooding, drought, erosion, wildfire, and heat.

Land Type	Description
Shrubland and Chapparal	Shrubland and chaparral compose approximately 42,000 acres (4%) of Sonoma's lands. Shrubland and chaparral areas are generally known to be rich in native species and biodiversity and are fairly resilient to heat and drought. However, resource users and managers have historically considered these lands less appealing than other land types. This has resulted in shrublands and chaparral suffering a significant amount of removal for agriculture and grazing, encroachment by development, and damage due to clearing for development and exposure to flooding and fires (Underwood et al., 2018). Recent studies have found that the extreme droughts, as well as an increase in the intensity and duration of extreme heat events, are causing significant damage to these vegetative communities.
Developed Lands	Sonoma County has about 70,500 acres (6.7% of lands) of developed lands, which include urban areas, human development in non-urban areas, and infrastructure and utilities in both urban and non-urban areas. Interspersed within developed areas are a variety of natural communities and habitats, creating a mosaic of built environment and natural spaces. Urban forests, streams, wetlands, and community parks contribute significant social, economic, and ecological benefits, as well as contributing to climate resilience. However, the benefits from urban trees and green spaces, in addition to naturalized riparian corridors or green infrastructure, are not experienced equally across the county. Focusing these benefits equitably across the county will increase resilience to the entire county and reduce the intensity of hazard events, as well increasing the potential for carbon sequestration, creating a continuous network of healthy, climate-resilient lands across the county.

ECOREGIONS

Characterizing and assessing the scope of diverse and unique natural resources of Sonoma County required identifying a spatial framework that acknowledges the underlying physical processes and patterns that drive habitat suitability for living organisms and feasibility for different land uses, including agricultural lands and production. Our team used the U.S. Environmental Protection Agency (U.S. EPA) Level IV ecoregions as a foundation for defining ecological land classifications within the county using distinctive physical and biological features such as geology, landform, soil, vegetation, climate, wildlife, water, and human factors. EPA developed ecoregions based on similar variations of environmental characteristics that influence biological community use and composition. As shown in Figure 1, the regions are used to support a variety of planning and assessment applications for

Figure 1. Ecoregions in Sonoma County.



large geographic areas (Omernik & Griffith, 2014). The physical and biological characteristics of each ecoregion provide information on the suitability of the area for native plants and animals, as well as

agricultural lands and production. The Lands Strategy contains more details on each of Sonoma's nine ecoregions.

Landscape- and Watershed-Scale Project Recommendations

The impacts of climate change on Sonoma County's natural and working lands are not anticipated to be uniform and will vary based on some of the vulnerability characteristics that are inherent to specific vegetation communities, as well as throughout the landscape system (Weiskopf et al., 2020). Certain natural communities, species, agricultural types, and human communities are more likely to readily adapt to a changing climate based on existing resilience characteristics, while others will be more sensitive due to existing or underlying factors and stressors. The recommendations below are actions the County should prioritize at the county-wide scale:

- 1. Bring climate resilience to people most at risk so that resilience projects—such as resilient buffer zones, urban stream restoration, and support for regenerative agricultural practices—can provide benefits and reduce risks to disadvantaged and marginalized populations.
- 2. Conserve and manage forests—including conserving existing healthy forests and conserving, managing, and restoring degraded forests in high-fire-risk zones—through climate-resilient management practices and reforestation approaches that mimic historical ecological patterns. These actions will promote a protected mosaic of different land types that can provide risk reduction, promote genetic transfer and wildlife migration, and allow for habitats, wildife, and vegetation to shift and adapt to new climate conditions.
- **3.** Make Sonoma County a sponge so it can fully realize the climate resilience benefits offered by aquatic habitats, such as the ability to capture and store water and release it to adjacent rivers, streams, and soils. Through projects such as nature-based approaches to shoreline management, design and planning for flood resilience, and conservation and restoration of headlands, coasts, and bays, Sonoma County can greatly strengthen the resilience of its aquatic ecosystems.
- 4. Conserve and restore native grasslands through promoting regenerative practices that can restore grasslands to native species and sequester and store carbon above and below the ground. These actions could help grasslands become an important contributor to the county's overall carbon reduction goals. These actions reduce water usage by increasing root depth and the water storage capacity of the soils, help the County find new sources of funding, and create more sustainable grazing lands. Climate-resilient rangeland management practices also contribute to flood, fire, and heat risk reduction countywide.



Cows Grazing on Uncle Henry's Ranch in Sonoma County.

5. Increase and connect conserved lands to help reduce the current fragmentation of Sonoma County's conserved areas, increase the size of conserved lands, and create space for migration of species and habitat due to climatic shifts. Through tools such as conservation easements, strategic land aqcuistion, carbon banking and carbon sequestration planning, and more, the County has an opportunity to undertake actions at the scale of change necessary to improve climate resilience throughout its natural and working lands for the whole county's benefit.

- 6. Develop partnerships to increase climate resilience to take advantage of the skills, knowledge, and capacity of the wide range of agencies, organizations, private businesses, private landowners, farmers, grazers, agricultural organizations, community organizations, and Native American tribes in Sonoma County. Many of these entities are already working on these issues at smaller geographic scales or in relation to a particular climate hazard, and promoting coordination among these organizations could help build trust, increase capacity, advance projects, and ultimately share the benefits and responsibilities of taking action to build climate resilience.
- 7. Support and increase regenerative agricultural practices that can help strengthen efforts throughout the county to adapt to climate, reduce risks, and sequester and store carbon at a meaningful scale. Regenerative agricultural practices applied to croplands and vineyards would provide significant climate resilience benefits to soils, reduce water usage, improve water quality, protect and restore native species and aquatic areas, provide for wildlife and genetic corridors, protect and restore riparian corridors, protect food security, and serve as a buffer from other hazards such as flooding, wildfire, and heat.

Organization of the Lands Strategy

Collectively, the content within this Lands Strategy can help the County and its partners understand the climate risks facing various lands throughout the county and determine region-specific and landscape-wide projects and actions that could help strengthen the resilience of the ecosystems and people throughout Sonoma County. This Lands Strategy includes six chapters:

- Chapter 1 (Introduction to the Sonoma County Climate-Resilient Lands Strategy) and Chapter 2 (Climate Resilient Lands Strategy Process) provide an overview of the purpose of the Lands Strategy and how the County of Sonoma is defining climate resilience, in addition to highlighting the process used to develop the Lands Strategy.
- Chapter 3 (Climate Hazards) provides details regarding the five main climate hazards that are projected to increase in frequency, intensity, and duration and create increasing impacts to Sonoma County's natural and working lands. This chapter offers an in-depth discussion of historical and projected climate trends, in addition to highlighting secondary hazards that could result from these stressors.
- Chapter 4 (Climate-Resilient Lands and the Sonoma County Landscape System) offers a profile of the eight land types found throughout the county, including their characteristics, benefits, challenges, and risks, as well as strategies to strengthen their resilience. The chapter also summarizes system-wide, landscape-scale findings and provides priority landscape- and watershed-scale project recommendations the County should prioritize to improve resilience.
- Chapter 5 (Sonoma County Ecoregions) provides details on the nine ecoregions that constitute Sonoma County. Each ecoregion profile includes information regarding demographic characteristics, unique or extraordinary qualities, land use patterns, possible climate change impacts, potential climate resilience strategies and projects, and more.
- Chapter 6 (Project Planning, Design, and Implementation) provides a framework and process for the County and others to plan for, select, design, and implement new resilience-related projects. The chapter also outlines potential funding and financing strategies the County and its partners could use to secure funds to support resilience project implementation. Finally, the chapter outlines the County's ongoing framework for implementation and engagement as it moves forward with implementing this Lands Strategy.

I. Strategy Overview

Sonoma County, comprising over 1.1 million acres (1,500 square miles) and with a population of approximately 488,000 people, hosts a diverse landscape with coastal geography, varied topography, and microclimates that collectively support an array of ecological zones, plant and animal species, working lands, waters, and communities (Ag + Open Space, 2021a). Located at the heart of the California Floristic Province, a globally recognized biodiversity hotspot, Sonoma County encompasses a multitude of vegetative communities and northern California habitats (Sonoma County Community Foundation & Sonoma Water, 2010), ranging from aquatic ecosystems to agricultural lands to developed areas. Lands within Sonoma County have a high degree of climatic variation that ranges from a marine climate on the coast, and then a coastal warm climate inland, in addition to a variety of topographic and geologic landscape (Sonoma Veg Map, 2020). While these conditions currently support a range of habitat and species diversity, habitats and species are also vulnerable to dramatic and rapid climate changes.

To increase climate resilience throughout Sonoma County, the administrative district of the County of Sonoma (hereafter referred to as "the County") and its partners must act now to conserve, manage, and restore the natural and working lands that support Sonoma's social, ecological, and economic health. This critical Climate Resilient Lands Strategy ("Lands Strategy") focuses on achieving climate resilience by preserving and enhancing the benefits provided by the county's natural and working lands—such as clean water, clean air, food security, parks and trails, biodiversity, and the ability to adapt to changing conditions. Natural and working lands also play a significant role in climate resilience. Healthy lands can reduce risks to wildfire, flood, drought, and heat, in addition to providing strengthened protection for the county's communities, critical infrastructure, and treasured forests, croplands, vineyards, grasslands, coastal areas, riparian habitats, and parks that are so integral to the county's ecological, social, and economic stability. This stability provides direct benefits to the communities, workers, and others who rely on a healthy and safe county for their livelihoods and wellbeing, food security, housing, and more. With its mix of forests, riparian corridors, grasslands, crops, vineyards, and grazing lands, Sonoma County has a great opportunity to improve the capacity of these lands to contribute to climate resilience, mitigation, and adaptation. Improving this capacity directly benefits the communities, workers, and others who rely on a healthy and safe county for their livelihoods and wellbeing, improving food security, protecting existing housing, and providing for jobs and working lands. By maximizing the resilience of natural systems and working landscapes in a way that prioritizes resilience, equity, and sustainability, the County can achieve multiple objectives in a way that is effective, efficient, and adaptable.



Animals Grazing at Taylor Mountain Regional Preserve, Sonoma County.

The state of California recognizes the power of natural and working lands to improve climate resilience through two recent major initiatives: the Natural and Working Lands Climate Smart Strategy, released in 2021, and the Pathways to 30x30, released in April 2022. California has been designates one of the world's 36 biodiveristy hotspots, and within the state, Sonoma County is specifically recognized as a biodiversity hotspot. Sonoma County is also known around the world for its vineyards, croplands, and dairy products. These working lands are critical to food security within the county and the livelihood of small farmers, farmworkers, local grocers, and many others who rely on the county's working lands.

The County of Sonoma—working with the state of California, Native American tribes, and partners within the county that include Resource Conservation Districts (RCDs), land trusts, farmers, vintners, grazers, private landowners, businesses, and local organizations—has a once in a lifetime opportunity to increase the resilience of Sonoma's natural and working lands, reduce climate risks, increase ecological and community resilience, and contribute the health and adaptability the whole county. To help the County work toward achieving these critical goals, the purpose of the Lands Strategy is to:

- Restore the resilience benefits of natural and working lands in order to sequester and store carbon.
- Reduce the frequency and intensity of climate risks to the county's natural and built assets.
- Provide other ecological and community benefits including clean air and water, abundant and equitably accessible green spaces, and increased trust and capacity among the public, private, Tribal, and other partners necessary to achieving the Strategy's outcomes.

II. Opportunities to Strengthen Resilience

The County has completed a range of climate adaptation, mitigation, and resilience work within Sonoma over the last 10 years. In addition, a significant number of organizations within the county work on natural and working lands issues. Collectively, these efforts have resulted in a numer of unique opportunities and challenges. The County will need to address these challenges to develop and implement a coordinated, countywide strategy. Table 2 below highlights key opportunities and challenges throughout the county.

Theme	Opportunities	Challenges
Capacity, coordination, and funding	 High-quality and high-functioning nonprofit, public agency, research, and land trust organizations that work on Sonoma County climate issues (e.g., Sonoma Water, Sonoma Ecology Center, Regional Parks, Pepperwood Preserve, University of California Cooperative Extension Sonoma County, and more). High-resolution, high-quality data on much of the lands and waters in the county, including through the <u>Sonoma</u> <u>County Veg Map</u>. 	 Lack of coordinated action among multiple partners. Critical work is being done by organizations that rely on grant funding and donations, with few ongoing stable funding sources.

Table 2. Key opportunities and challenges to strengthen resilience in Sonoma County.

Theme	Opportunities	Challenges
Governance structure	 Unique governance approaches of Ag + Open Space and the Regional Climate Protection Authority (RCPA) that offer an opportunity to take action more directly and across sectors and to leverage resources and capacity. 	 Lack of staff and capacity to carry out needed work in a timely manner (e.g., engagement, outreach, planning and implementation). County agencies operate at different levels of capacity related to climate adaptation, mitigation, and resilience.
Partnership	 Great potential for partnerships among tribes, RCDs, farmers, farmworkers, local business owners, environmentally aware community members, and government. Many tribal communities are willing to partner and have significant ecological and cultural knowledge of the lands and waters of Sonoma County. 	 Many organizations are already part of existing collaborations and partnerships and have limited capacity and bandwidth for new, climate resilience-focused efforts. Organizations have various degrees of technical capacity related to adaptation, mitigation, and resilience.
Small landowner partnership and coordination	• Many small farmers are committed to applying ecological principles on their farms.	• Implementing new practices (some of which may be technically complex) can be difficult for small farmers with limited resources and capacity.
Current land use patterns	 Sonoma has historically used urban growth boundaries and greenbelts to protect its natural and working lands and provide benefits to communities. Significant amount of undeveloped land with high-quality habitat, biodiversity, diverse species and landscape mosaics, and horizontal and vertical diversity. Large proportion of conserved and protected land across all ecoregions. 	 Natural and working lands have been altered and degraded by development, pesticide use, and invasive species, as well as lack of management, staff and financial resources, and community and organizational capacity. Lands also face increasing risks from climate change, and the network of protected lands is fragmented and separated by significant gaps. Natural and working lands have faced and continue to be at considerable risk from wildfire, heat, drought, sea level rise, and long-term flooding.
Local communities and workers	 Many communities, workers, and others rely on and contribute to the robust economy and lands of Sonoma County and are committed to strengthening its resilience. The use of regenerative farming practices could improve the health and safety of local communities and workers by reducing exposure to chemicals and pesticides. 	 Farmworkers are being exposed to wildfire smoke, an increasing number of high-heat days, and air quality degradation. A lack of climate resilience qualities exists in both urbanized and rural areas, exposing communities in parts of Sonoma County to high risks and fewer resources to respond to those risks. A lack of affordable housing increases pressure on community members, workers, the land, and its resources.

III. Lands Strategy Project Team and Engagement Approach

The Lands Strategy was led by a core team representing the Sonoma County Agricultural Preservation and Open Space District (Ag + Open Space) and the County of Sonoma Climate Action and Resiliency Division (Climate Division) and funded by both the Climate Division and Ag + Open Space. The core team met weekly to coordinate engagement and outreach, identify data and information sources, and provide input on direction and desired outcomes.

It was critical for the project team to engage a broad range of organizations to ensure the Lands Strategy was informed by a diversity of perspectives and the expertise of local partners from other County agencies and outside organizations. The project team started by forming a Technical Advisory Committee (TAC) and an Implementation Advisory Group (IAG) that advised the core team on data sources, social and ecological indicators, project types, and existing projects and policies within the county. Over the course of the project, the TAC met five times and the IAG met four times, with two of the meetings being held jointly.

In addition to these standing groups, the County and the project team conducted outreach and engaged with a range of organizations and community and issue area representatives. Topic areas discussed included climate equity, just transition, worker rights and health, and agroecological farming practices. The project team also initiated engagement with local Native American tribes through a formal consultation. The County invited all five federally-recognized tribes in Sonoma County to participate, and four tribes participated and provided their insights and priorities for the Lands Strategy. For meeting agendas see Appendix B. In addition to the engagements and consultations described above, the team is holding a 30-day public comment period in June and July 2022 and a public workshop in June 2022. More details on the engagement process and outcomes are in Chapter 2.

IV. Strategy Objectives and Defining Resilience in Sonoma County

To guide implementation of the Lands Strategy, it is critical to have a clear definition of resilient lands and objectives for how the County and its partners will use this document. Through work with the TAC and IAG, the project team developed description and objectives below to guide this Lands Strategy.

Climate Resilient Lands Definition

Through this Lands Strategy, the County is working to build resilience into its natural and working landscapes, which encompass a diverse array of public and private uplands, soils, forests, chaparral, rangelands, coastal areas (including estuaries and oceans), riparian habitat, urban green spaces, wetlands, farms, and vineyards. A resilient landscape system is one that can:

- 1. Adapt and offer protection to ecosystems and communities from extreme events and increasing climate risks.
- 2. **Provide critical ecological, economic, and social functions and benefits**—such as habitat for native species, improved agricultural production, methane reduction, carbon sequestration, clean water

and air, food access and security, and more—to the county's human, built, and natural communities and systems.

- 3. **Reduce risk** to the county's natural, human, and built communities, with a priority on underserved and under-resourced communities.
- 4. **Promote equitable distribution of benefits** to the county's residents, with a focus on underserved and under-resourced communities.

Climate Resilient Lands Objectives

To promote continued resilience of the natural and working lands system, the County will work with communities and public and private landowners to ensure that there are adequate financial and personnel resources, institutional capacity, and infrastructure for sustainable management and maintenance of the landscape system over time. Collectively, the county's natural and working lands will serve as an adaptable and redundant system that is integrated into the County's water, mobility, housing, and public health systems and institutions to provide resilience, sustainability, and capacity over the next century and beyond. Building on the County's goals for climate resilience, this Lands Strategy aims to address the following objectives:

- Conserve, manage, and restore as much of the county as possible across public, private, natural, developed, and agricultural lands.
- Focus early actions on areas with the greatest potential for carbon sequestration, climate risk reduction, and biodiversity enhancement.
- Provide a forum for coordinated action on climate resilience in Sonoma County.
- Reduce fragmentation of the natural lands system by adding to conserved spaces, increasing connections and corridors, and working with private landowners to develop shared management strategies.
- Partner with Native American tribes within Sonoma County to advance traditional ecological knowledge and preserve tribal cultural resources and tribal cultural properties.
- Identify funding and financing strategies within the county, state, federal, and private funding to advance this innovative and bold plan.
- Prioritize equity and climate justice approaches that are measurable and clear.



Community Hike at Taylor Mountain Regional Preserve, Sonoma County.

V. Existing Efforts and Plan Alignment

The Lands Strategy is informed by many recent plans and efforts in the county, region, and state related to climate change. We worked with the TAC and IAG to identify the most relevant and recent resources. Since the strategy is both multi-hazard and multi-issue, there were a significant number of high-quality, recent documents and resources to support this work and serve as a strong foundation for this strategy. Below, we summarize details related to a few key resources that we reviewed in developing this Lands Strategy. Most resources reviewed related to Sonoma County itself (Table 3); however, the state of California also has a wide range of planning, policy, and programs related to climate adaptation, mitigation, and resilience of natural and working lands (Table 4). Sonoma County's resources and needs are closely aligned with state of California climate resilience priorities, particularly the Natural and Working Lands Climate Smart Strategy and Pathways to 30x30, both of which are highlighted below in Table 3.

A full list of work reviewed for this project is included in Appendix C.

Table 3. Existing efforts related to Sonoma County.

Sonoma County–Specific Efforts


Sonoma County Ag + Open Space Vital Lands Initiative

Ag + Open Space's <u>Vital Lands Initiative</u>, adopted in 2021, provides a vision for the conservation of Sonoma County's open spaces, biodiversity, agriculture, parks, trails, and wide range of natural communities, such as forests, rivers, and grasslands. The Vital Lands Initiative provides a clear summary of the current state of conservation in Sonoma County, including that Ag + Open Space has conserved over 122,000 acres of land, or the equivalent of 12% of Sonoma County's total acreage. Built on a significant amount of community engagement, it was important when developing this Lands Strategy to understand key themes from this engagement; these themes are discussed further in Section II below. We considered these and other comments, as well as the goals and priorities of Vital Lands in the development of the Lands Strategy.



Sonoma Water Climate Adaptation Plan


Another important recent planning initiative to consider in our work was <u>Sonoma Water's Climate Adaptation Plan</u> (CAP), adopted in 2021. Specific to Sonoma Water's assets and services, the CAP includes climate objectives and climate change scenarios for temperature, flooding, wildfire, drought, sea level rise, and extreme precipitation, which we considered while developing our assessment and our recommendations for project types to increase climate resilience. Sonoma Water's CAP also includes a summary of findings related to most significant risks, which include water supply, flood management, and sanitation. There were several relevant actions recommended in the CAP that this Lands Strategy also identifies as priorities, including developing and implementing a regional flood management strategy and improving watershed management with a focus on healthy headwaters.



Sonoma County–Specific Efforts

Portrait of Sonoma County

The <u>Portrait of Sonoma County</u> was updated in 2021 and provides an overview of the demographic characteristics of Sonoma County. The document is a summary of the data and information available about the people who live within Sonoma County and highlights demographic, health, and quality of life factors, such as life expectancy, access to knowledge, and a decent standard of living. In addition to the characteristics of the people within the county, the portrait includes a summary of the challenges people face in Sonoma County, which includes wildfires, the COVID-19 pandemic, the affordable housing shortage, economic insecurity, and disproportionate harm falling on communities of color. The information in the Portrait of Sonoma County, as well as use of the <u>Metropolitan Transportation Commission's Equity Priority Communities</u> data, informed the project locations, approach, engagement, planning, design, and implementation.



Sonoma County Multijurisdictional Hazard Mitigation Update 2021

In 2021, the County completed an update to its <u>Multijurisdictional Hazard</u> <u>Mitigation Plan</u> (HMP) (Permit Sonoma, 2021b). The County is using the HMP to help establish priorities for hazard mitigation. In developing this Lands Strategy, our team assessed these priorities to ensure alignment with the recommendations and priorities being developed for the Lands Strategy. Relevant objectives related to retrofitting, purchasing, mitigating, and relocating structures in high-hazard areas; preventing or discouraging new development in hazardous areas; and considering the impacts of natural hazards in all planning mechanisms that address current and future land uses within the planning area.

The HMP also included a survey of the community. One question asked which hazards people were most concerned about. Respondents ranked wildland fire first, followed by climate change and drought. Other relevant concerns included loss of development and vineyard expansions, damage to forests from the wildfires, as well as wildfire concerns related to development expansion and a lack of forest management.

Sonoma County RCPA's Climate Mobilization Strategy

The RCPA's <u>Climate Mobilization Strategy</u> details actions that could be taken within Sonoma County to reduce greenhouse gases significantly by 2030. Adopted by the RCPA Board of Directors in 2021, the strategy focuses on solutions that are resilient, equitable, and transformative. Within the Climate Mobilization Strategy, the RCPA organized policy strategies in relation to four key initiatives: decarbonization, carbon sequestration and ecosystem services, resilience and adaptation, and equity and community engagement. The Climate Mobilization Strategy provides broad findings and recommendations that are useful as a starting point when considering project types and priorities for this Lands Strategy, and it served as a helpful resource for developing carbon sequestration and greenhouse gas emissions projects.






Table 4. Existing efforts related to the state of California.


Statewide Efforts

Natural and Working Lands Climate Smart Strategy 2021

The state of California continues to be a leader in climate resilience, and the <u>Draft</u> <u>Natural and Working Lands Climate Smart Strategy</u>, which the state released for public comment in October 2021 and has yet to finalize, is an example of this leadership. The strategy includes an assessment of the benefits of the state's different landscape types, recommended priority actions and approaches, and profiles for different regions in the state (California Natural Resources Agency, 2021). The state's approach for considering the climate resilience potential of its various types of natural and working lands, as well as its consideration of opportunities to address climate change, informed the approach of this Lands Strategy in considering ecoregions, project types, and recommended actions.

Pathways to 30x30 California 2022

The state released the <u>Pathways to 30x30 California</u> strategy in April 2022. The report provides a range of actions designed to result in 30% of California's lands being conserved by 2030. This goal translates specifically to six million acres of land and half a million acres of coastal waters. Currently, California has conserved 24% of its lands and 16% of its coastal waters; the strategy provides clear objectives for how California can reach its 30x30 targets and articulates the benefits of increased protection of land and waters. The 30x30 strategy also includes principles for advancing justice, equity, diversity, and inclusion. These principles provided support for the approach outlined in the Lands Strategy of including social indicators, as well as screening and performance criteria to ensure that climate equity and justice are built into the County's approach to project engagement, planning, design, and implementation.



VI. Engagement Process

The County coordinated a robust engagement process to ensure it considered multiple stakeholder perspectives during the development and refinement of the Lands Strategy. The Lands Strategy also draws upon the findings of the Vital Lands Initiative engagement process. The sections below summarize the County's engagement philosophy and the County's engagement approach while developing this strategy. Figure 2 highlights the main groups engaged throughout the development process, all of which are described in more detail in the sections that follow.

Figure 2. Groups engaged during strategy development.

Technical Advisory Committee (TAC)

- Provided insights and feedback regarding the best available science, data sources, information gaps, areas of uncertainty, climate projections, and project types.
- Included representatives from organizations such as Sonoma Ecology Center, the Carbon Cycle Institute, Sonoma County Ag + Open Space, Sonoma Water, and more.

Implementation Advisory Group (IAG)

- Provided insights and feedback regarding County priorities, assessment and prioritization criteria and processes, and project implementation recommendations.
- Included representatives from organizations such as Permit Sonoma, the Sonoma RCPA, Sonoma Land Trust, and more.

Tribal Representatives

- Provided input regarding critical tribal land resilience priorities, risks from climate change to tribal lands and cultural resources, and strategies for ongoing tribal engagement.
- Included representatives from the Dry Creek Rancheria Band of Pomo Indians, the Federated Indians of Graton Rancheria, the Lytton Band of Pomo Indians, and the Kashia Band of Pomo Indians.

External Stakeholders

- Provided feedback on community priorities, potential project types and locations, and effective strategies for ongoing public engagement and feedback.
- Included representatives from organizations such as North Bay Jobs with Justice, Pepperwood Preserve's Native Advisory Council, Red H Farm, and more.

Engagement Philosophy

Throughout development of the Lands Strategy, the County engaged diverse members of our broader community to deepen our understanding of both technical and culatural aspects of resilience and land management. This engagement helps us identify data sources, connect to the best available science, offer input and advice on recommended resilience actions, and ensure the County agencies and outside organizations can use the outcomes of the Strategy to advance their own priority actions. The County strove to provide a forum that allowed partners to:

- Share ideas and information regarding existing efforts and knowledge so the Lands Strategy builds on and leverages existing work, rather than replicating other efforts, to help develop a countywide approach to resilient natural and working lands.
- Offer feedback and engage in conversation on components of the Lands Strategy to ensure it reflects the priorities and needs of agencies, organizations, and communities in the county.
- Strengthen relationships and trust between the partners and the County to promote future collaboration on or funding of priorities and projects identified through the Climate Resilience Plan. Engagement activities also helped identify partnerships that could allow different priorities to be implemented together more efficiently and effectively by finding shared issues and key geographies for priority action.

Existing Engagement Efforts

As mentioned earlier, the Lands Strategy is built on the foundation of many recently adopted plans and processes that identify community priorities and interests. With input from the TAC and IAG, we identified the following engagement processes as most relevant and useful for insights into the County's views and priorities on the natural and working lands and climate resilience. For a summary of the work that we reviewed for the Lands Strategy, see Appendix C.

Vital Lands Initiative Engagement

In developing the Vital Lands Initiative, Ag + Open Space conducted an extensive public engagement process. Beginning in 2017, they held over 150 meetings and workshops, which allowed for receiving input from over 600 community members. The County also coordinated closely with the general public, tribes, technical advisors, and the County of Sonoma Board of Directors, Fiscal Oversight Commission, and Advisory Committee. To ensure opportunities to engage Spanish-speaking populations, the County created a Spanish-language website and associated outreach material, in addition to providing simultaneous translation services at meetings and conducting specific outreach meetings to Latinx groups throughout the county.

The extensive community meetings held for the Vital Lands Initiative provided useful feedback that the County drew upon in developing the Lands Strategy. (See Appendix B of the <u>Vital Lands Initiative</u> for a summary of findings from this process). Table 5 below highlights major themes from the Vital Lands Initiative that the County drew upon in engagement for and development of this strategy, in addition to detailing actions the County took to address comments that arose from this previous engagement.

Theme	Actions Takon in Lands Stratogy to Address Comments
The importance of connected conservation corridors for both recreational and wildlife purposes.	Actions Taken in Lands Strategy to Address Comments Indicators, as well as screening and performance criteria to prioritize projects, described within this strategy focus on the importance of habitat connectivity and corridors.
The need of the agricultural community for new and additional tools for agricultural protection, as well as increased agricultural diversity.	The project types described in the strategy present examples of potential tools and frameworks—with a focus on restorative agriculture and agroecological frameworks—the agricultural community could use to strengthen protection and resilience of agricultural lands.
The opportunity for using education of the public to increase understanding of the importance of protection and management of natural and working lands.	Development of this strategy included an extensive public engagement process to learn from the community regarding their priorities for resilient lands. The final chapter of this strategy also outlines how the County will continue to engage the public throughout strategy implementation.
The critical role of vegetation and fuels management in promoting resilient landscapes.	The ecoregions and project types presented in the strategy highlight the importance of diverse vegetative habitats, as well as fuels management and other proactive land management strategies, in strengthening landscape resilience.
The need for a clear prioritization process (including linkages to funding opportunities) for projects that strengthen resilience of natural and working lands.	This strategy includes a detailed decision-making process that will help the County prioritize climate-resilient lands projects.
The importance of public access to both urban and rural open space for communities throughout the County.	Indicators, as well as screening and performance criteria, within this strategy emphasize the importance of public access for urban and rural open space. Proposed project types also underscore the key role open spaces play in strengthening landscape resilience.

Table 5. Key themes from Vital Lands Initiative public engagement and how the Lands Strategy addresses these themes.

Other County of Sonoma Engagement Efforts

The County also conducted extensive stakeholder engagement as part of two other recent initiatives: development of the <u>Sonoma Water Climate Adaptation Plan</u> (CAP) in 2021 and the <u>Sonoma County</u> <u>Multijurisdictional HMP</u>, led by Permit Sonoma and also adopted in 2021.

For the Sonoma Water CAP, Sonoma Water engaged contractors, Sonoma Water customers, partners, other state and federal agencies, research institutions, and the general public as part of its engagement process. Sonoma Water held in-person meetings with stakeholders prior to the COVID-19 pandemic, as well as a series of targeted virtual engagement and individual meetings throughout the pandemic to discuss the vulnerability and risk assessment conducted for the CAP, as well as development of the adaptation strategy and preparation for the CAP. (See Sonoma Water's <u>2021 Stakeholder Engagement</u> <u>Plan</u> for details regarding the various stakeholder groups engaged.)

For the HMP, Permit Sonoma established a stakeholder steering committee to provide guidance throughout the engagement process. The committee included representatives from partner organizations, as well as citizens and other stakeholders in the planning area. The steering committee held nine meetings in 2020 and 2021. These meetings allowed the committee to work through a range of topics, including the planning process, how to identify hazards of concern, plan objectives, and identified projects. (For a detailed summary of public engagement, see Appendix A of the <u>Multijurisdictional HMP</u>.)

Technical Advisory Committee

The County formed a TAC to bring together experts in Sonoma County to help the project team identify the best data sources and data and information gaps, discuss areas of uncertainty, and assist the team with selecting downscaled hazard projections and scenarios to ensure recommended projects are robust and adaptable. A critical component of the TAC's work was to review and refine recommended projects, provide input on the decisionmaking process for designing and prioritizing projects, and ensure the County could maximize benefits and reduce negative externalities. The TAC included representatives from a variety of County government agencies, research organizations, and nonprofits (see box to the right), and the County engaged with the TAC through a series of five virtual working meetings.

TAC Members

- Rob Bamford, Northern Sonoma County Air Pollution Control District
- Caitlin Cornwall, Sonoma Ecology Center
- Torri Estrada, Carbon Cycle Institute
- Susan Haydon, Sonoma Water
- Valerie Minton, Gold Ridge Conservation District
- Lisa Micheli, Pepperwood Preserve
- Melanie Parker, Sonoma County Regional Parks
- Allison Schichtel, Sonoma County Ag + Open Space
- Sam Veloz, Point Blue Conservation Science

During discussions with the TAC, the group affirmed the importance of considering and prioritizing critical County assets, equity, and marginalized communities within the context of this Lands Strategy and actions the County will take to strengthen the resilience of its lands. The TAC also provided extensive feedback regarding climate and hazard projections and helped direct the County toward many relevant resources that subsequently were used while developing this strategy. Table 6 below summarizes additional key themes raised by the TAC and how the County has reflected these themes in developing the Lands Strategy.

Theme	Actions Taken to Address Comments
The importance of having specific, scientifically- grounded indicators to assess resilience.	The social and physical indicators of climate resilience used to inform the Lands Strategy were revised extensively based on TAC feedback. TAC feedback on the indicators also helped inform development and identification of the screening and prioritization criteria that are part of this strategy's decision-making framework.
The communities and institutions that manage and are dependent upon natural and working lands must be reflected in defining resilience for Sonoma County. Having strong and high-capacity communities and institutions is a key component of resilience. Issues of worker health and safety (e.g., farmworker exposure to risk) are integral to considering social	The Land's Strategy's resilience definition now reflects TAC feedback, in addition to identifying indicators, screening, and prioritization criteria that can help the County assess how well potential projects may be addressing these issues. The Lands Strategy now includes additional indicators, as well as prioritization criteria, related to worker
resilience of lands. Food security is a critical issue and important indicator of resilience for the County.	health and safety. The Lands Strategy now includes additional indicators and prioritization criteria related to food security; this theme is also now reflected in the County's definition of resilience.
Regenerative agriculture and agroecological practices are increasingly emerging as innovative techniques for advancing resilience of agricultural lands.	Recommended project types include a strong focus on regenerative and agroecological farming practices.

Implementation Advisory Group

In addition to the TAC, the County also formed an IAG comprised of local agencies and organizations that hold a wealth of critical knowledge and are working on resilience projects and efforts (see box). An important characteristic of this group is that the County selected participants to represent agencies and organizations that will ultimately be the end users of the Lands Strategy. This purpose of the IAG was to advise the project team on available data and resources, identify county priorities, and provide input on assessment, evaluation, and project implementation recommendations. Their participation helped ensure that the Lands Strategy is not redundant to the work of their organizations, but serves to integrate their work into the plan in a way that results in robust and implementable actions. By working in partnership with the IAG through a series of four working meetings, the County worked to ensure the Lands Strategy will advance the goal of integrating the County's resilience work and positioning the County for funding and financing by building a vision that is shared and aligned across agencies, organizations, and sectors.

Like the TAC, the IAG provided useful feedback on the County's overall approach to the Lands Strategy, as well as detailed comments that helped shape the direction of the indicators, screening, and prioritization criteria. The IAG also affirmed the utility of analyzing the County's resilience and determining project types according to ecoregions (see Appendix A for more detail).

Table 7 below summarizes additional key themes raised by the IAG and how the County has reflected these themes in the development of this Lands Strategy.

Table 7. Key themes raised by the IAG and how the Lands Strategy addresses these themes.

Theme	Actions Taken to Address Comments
Clearly defining the different components of a	The strategy's definition of resilience now incorporates
resilience system is necessary to demonstrate the	comments of the IAG and delineates the various
various factors that will constitute natural and working	aspects of a resilient landscape.
lands resilience within the County.	
U.S. EPA Level IV ecoregions of California provide a	This affirmed the County's approach and underscored
useful data source for determining ecological zones	the importance of defining project types and priorities
within Sonoma County.	based on EPA's ecoregions data.
In determining ecoregions and project types, it is	The strategy includes detailed examination of existing
important to consider some of the detailed and precise	data regarding the diversity of vegetation present in
data available for different areas, such as that through	various ecoregions.
EPA's ecoregions, as well as the <u>Sonoma Veg Map</u> .	
The potential of creating management strategies for	The project types described within this plan reflect
biodiversity and carbon sequestration is an important	potential practices that could help reduce methane
factor in considering how natural lands may be able to	and increase carbon sequestration potential.
strengthen resilience.	

Tribal Engagement

Native American tribes throughout the region are critical partners for the County's approach to climate-resilient lands. To identify tribal priorities and opportunities for aligned approaches and future partnerships, the County initiated engagement with representatives from the Dry Creek Rancheria Band of Pomo Indians, the Federated Indians of Graton Rancheria, the Lytton Band of Pomo Indians, and the Kashia Band of Pomo Indians. (Note that the County sent a request for participation to all five federally-recognized tribes; however, only four were able to participate.) The tribal representatives worked with the County to identify common objectives and shared experiences, and raised many important themes related to this Lands Strategy, which are listed below. The box below provides details on actions the County has taken and will take to address tribal feedback.

 Tribes have considerable experience and expertise to draw upon in designing strategies and projects to strengthen resilience of natural and working lands. The County should continue to determine proactive strategies for tribal engagement through its efforts to advance resilience throughout Sonoma.

Actions Taken to Address Tribal Feedback

Collaboration with tribes informed the County's development of indicators, screening and prioritization criteria, and project types. For instance:

- The County added indicators and screening criteria related to including tribal engagement, furthering tribal access, and considering tribal priorities and cultural resources.
- Moving forward, the County will hold regular meetings with tribes regarding Lands Strategy implementation to continue discussing themes that are important to the tribes, as well as details related to projects the County will implement based on the strategy.
- Meetings will also help identify potential opportunities for federal funding related to tribal land resilience, leverage tribal knowledge and experience, and ensure prioritization of critical issues for the tribes.
- Tribes and tribal representatives should be included early on in project development to identify critical assets and issues related to natural land resilience.
- A list of land features and values that are important to tribes, and a list of acknowledged highpriority tribal cultural resources and tribal cultural properties, could be useful in considering potential priorities for landscape resilience and determining potential climate resilience projects.

- Tribal representatives expressed concerns regarding issues of access (including ingress and egress) to tribal lands through state and county roads and how these roads could be impacted during disasters. It is important for the County to consider and prioritize the resilience of this infrastructure to ensure the safety of the tribes and their resources.
- The County should consider creating clear indicators of how to prioritize tribal cultural properties, resources, and infrastructure in concert with other indicators of resilience. The County should also be transparent regarding the process they will use to continue collaboration with the tribes.

Additional Stakeholder Engagement

To ensure broad representation of stakeholders and elevate perspectives from underrepresented communities such as equity experts, agricultural workers, farmers, and tribal communities throughout Sonoma, the County coordinated two stakeholder focus groups and additional targeted, smaller meetings with key stakeholder representatives. These focus groups and meetings included representatives from the following organizations:

- Ag + Open Space Advisory Committee
- Greenbelt Alliance
- LandPaths
- Municipal Advisory Councils
- North Bay Jobs with Justice
- Outdoor Afro
- Pepperwood Preserve's Native Advisory Council
- Red H Farms
- Regional Parks
- Sonoma County Community Development Commission

In the meetings, we provided stakeholders with an overview of the Lands Strategy and its development process, and requested feedback on the strategy goals, hazards, example projects, and the prioritization and decision-making process. Table 8 below summarizes key themes highlighted by the focus groups.

Table 8. Key themes raised by the IAG and how the Lands Strategy addresses these themes.

Theme	Actions Taken to Address Comments
It is important to bring climate resilience benefits to	Many of the project type concepts and their designs
areas that do not currently enjoy them. The County	stemmed directly from comments heard at the
should design projects with the most vulnerable	stakeholder meetings. These comments informed final
populations in mind. Additionally, the design of new	development of indicators and screening and
open spaces, parks, and trails should be transparent	prioritization criteria, including many related to
and actively include the community in the planning and	providing benefits to underserved and under-
decision-making process.	resourced communities.
The County needs to design outreach regarding the	Moving forward, the County will continue to prioritize
Lands Strategy and its subsequent projects in clear,	engaging the public early in project design as projects
common language. To promote ongoing outreach,	move forward from the strategy. The County will also
education, and participation, the County could partner	continue to collaborate with the groups engaged and
with community organizations.	other relevant community organizations throughout
	the implementation of this strategy.
Climate efforts should focus on systemic rather than	The Lands Strategy now reflects a more robust and
individual change. Similarly, natural and agricultural	serious consideration of how to consider natural and
lands and the people are not separate; they are one	working land resilience benefits in the context of
system and the County should consider them in that	developed areas.
way.	

Theme	Actions Taken to Address Comments
The County should consider how to protect and advocate for workers on natural and working lands whose jobs are threatened by climate change and additional social factors.	The Lands Strategy now includes additional indicators, as well as prioritization criteria, related to worker health and safety.
Transitioning from standard farming practices to more regenerative and ecologically-based practices can be difficult and costly. Additionally, it can be difficult for small farmers to access the resources that they need for resilience-focused projects. Providing technical assistance (e.g., grant-writing assistance, implementation support) is a critical tool the County could design in partnership with the communities it intends to serve and engage.	The Lands Strategy now includes many recommendations and project types related to promoting regenerative and ecologically-based practices.
Peer-to-peer learning among land managers, farmers, and others involved in resilience efforts in Sonoma can be a useful way to provide more technical assistance and grow capacity. RCDs could take a more active role in peer-to-peer learning.	The Lands Strategy now includes specific project types and recommendations related to promoting peer-to- peer learning.

Next Steps

The County plans on sharing this Lands Strategy with the Sonoma County Board of Supervisors in late Summer 2022. As the County moves forward with implementing this strategy, it will conduct ongoing community outreach and engagement to ensure that community members, organizations, public agencies, and private landowners—as well as farmers, farmworkers, and community organizations working on climate justice and the rights of the underserved—are included in the scoping, planning, design, and implementation phases of each project. The County will use ongoing stakeholder engagement to adaptively manage and update the Lands Strategy as needed.

VII. Planning Horizon

The Lands Strategy is intended to be broad enough to guide climate resilience projects in the near and mid-term and flexible enough to be adapted as conditions change to consider actions to address long-range climate projections. Since the Lands Strategy is focused on ongoing actions to conserve, manage, and restore as much of the county as possible to address the great needs and risks that climate change poses, the planning horizon for the Lands Strategy is long-range. While the near-term actions will focus on areas with the greatest potential to reduce carbon, manage risk, preserve native species and biodiversity, there are many additional actions included in the strategy that can be taken as opportunity arises, funding becomes available, or priorities shift.

In addition to the availability of resources, new findings will continue to emerge related to climate science and best practices for managing lands during extreme drought conditions, including reducing wildfire risks, and the projects that are implemented in the next five to 10 years will provide us with information that can be used to improve future project designs. These uncertainties and future opportunities are best addressed by a Lands Strategy that keeps open as many options as possible and provides the landscape the best chance to adapt by conserving and restoring large, interconnected, and diverse lands, while preserving and supporting agriculture uses that promote regenerative practices to sustain the land through a range of potential futures. Where appropriate in the project types, the Lands Strategy makes recommendations for near-term actions, and then potential adaptation measures for the mid-range and long-term resilience and sustainability of the lands. Additionally, some project types are programs, planning, or policy actions, and these will also have a near-term, mid-range, and long-range trajectory as they advance from scoping and planning to design and implementation. As projects continue to advance from the Lands Strategy, the County should revisit and revise it to ensure it remains relevant to the County and its partners.

VIII. Priority Landscape- and Watershed-Scale Project Recommendations

While the above section describes the principles for landscape- and watershed-scale resilience, the following is a list of recommendations for priority actions to advance those principles. The recommendations below are actions that the County should prioritize at the countywide scale, listed in alphabetical order:

BRING CLIMATE RESILIENCE TO PEOPLE MOST AT RISK

Why? Engagement for the Lands Strategy included organizations representing underserved and underresourced communities and workers. Representatives of these organizations shared the concern that underserved and underresourced populations were going to experience climate risks most acutely and would not be adequately engaged in the process to identify solutions. Representatives also observed that disadvantaged populations have less access to climate-resilient lands and their benefits. It is true that climate risks and resilience are not distributed equally (American Forests, n.d.). Disadvantaged and marginalized communities and populations are often the first to experience climate-related risks and have fewer climate-resilient characteristics in their communities (U.S. EPA, 2021). In Sonoma County, based on the data and findings analyzed for this Lands Strategy, many of these populations are located in developed lands, which have fewer naturally occuring and climate-resilient characteristics.

What? There are several projects recommended in the Lands Strategy that will provide climate-resilient benefits and reduce risks to disadvantaged and marginalized populations. These projects include Resilient Community Corridors, Resilient Buffer Zones, Support Regenerative Agricultural Practices, Urban Stream Restoration, and Green Infrastructure for Climate Resilience. Details on these projects are in Appendix A: Project Concepts.

Who? There are a number of County agencies and organizations that could lead projects to increase the climate resilience of the lands within which disadvantaged and marginalized populations live and work. Given the importance of these projects to reducing risk and increasing resilience to communities, workers, critical physical and ecological assets, and the economy, the County should prioritize taking the lead on securing funding, identifying partners, developing inclusive planning and design processes, and implementing these projects with private, nonprofit, educational, and other institutions.



Windsor Town Green, Sonoma County.

CONSERVE AND MANAGE FORESTS

Why? Forests make up approximately 50% of the land within Sonoma County. Forests are the most important climate asset and risk within the county. Healthy forests are the best natural defense against wildfires. Fire-resistent forest characteristics include older and larger trees, the presence of biodiversity and a landscape mosiac, stand and landscape complexity, and predominance of native species, as well as larger, connected areas of forestlands and other land types such as native grasslands, riparian corridors, and wetlands. Healthy forests store water in soils, roots, trees, and leaves, reducing the impacts of drought (Braatz, 2012). They also provide for healthy riparian corridors that reduce flooding, erosion, and runoff, as well as impacts from drought, by slowing and storing water in the landscape. Healthy forests provide climate benefits to the entire county, and not just to adjacent lands. These countywide, landscape-scale benefits include reducing the effects of high-heat days and nights, serving as firebreaks to communities across the county, and diverting water for environmental benefit that would otherwise create runoff, flooding, and erosion to downstream land uses.

Healthy, robust, and connected forests can sequester and store significant amounts of carbon. This sequestration and storage happens in layers, starting at the soils and root systems and moving up through the trees, leaves, and canopies. While many types of land can store and sequester carbon, forests have been found to have the second-largest potential (behind wetlands) for carbon sequestration if properly managed for that purpose (Fargione et al., 2018). Additionally, healthy forests resist wildfires, which contribute greatly to carbon emissions. In 2020, the estimated carbon emissions from California's wildfires was 111.7 million metric tons, more than any economic sector except for transportation (Morris, 2020).



Fire Manager Using Prescribed Fire to Maintain the Landscape (National Park Service).

What? Conserve existing healthy forests and conserve, manage, and restore degraded forests in high-firerisk zones. Prioritize conserving areas that increase the size of protected forestlands, provide connections with other conserved land, include aquatic lands and riparian corridors, and include topographic diversity and species complexity. Use climate-resilient forest management practices and test approaches including tree clustering and spacing that mimics historical ecological patterns. Implement the use of prescribed burns, grazing, and non-native species removal and fuel load thinning to benefit ecological resources and climate resilience. Introduce complexity and diversity of age and species to monocultural, dense forest stands. Conserve, manage, and restore the landscape to enable a protected mosaic of different land types that will provide risk reduction, genetic transfer, wildlife migration, and the ability for habitats, wildife, and vegetation to shift and adapt to new climate conditions (Kelsey, 2019).

For the projects recommended by this strategy that will contribute to conserving and managing forests for climate resilience, see Appendix A: Project Concepts. The most relevant projects are Adaptive Forest Management and Conservation Forestry, Fuels Treatment and Post-Fire Forest Restoration, Conserve and Restore Areas for Biodiversity, Prioritize Soils and Water, and Develop and Implement a Strategic Vision.

Who? Ag + Open Space should work closely with Regional Parks, Sonoma Water, and the other land trusts in Sonoma County to identify priority actions to increase the climate resilience of Sonoma County. These partners, and others such as that Native American tribes, should develop a common strategic vision to guide conservation, management, and restoration priorities and identify leads for each action and funding sources that can be used to implement the vision in phases based on the most urgent risk reduction and most significant resilience benefits.

CONSERVE AND RESTORE NATIVE GRASSLANDS

Why? Grasslands are referred to as herbaceous by the Sonoma County Vegetation Map. This vegetation type is frequently used as grazing land in Sonoma County and, at 25% of land cover, grasslands make up a significant percentage of the county's lands. Both the amount of acreage and the potential for improved management make grasslands an important climate resilience priority for the County to pursue. Both the TAC and IAG identified grasslands and grazing lands as having agricultural and ecosystem value, presenting opportunities to increase climate resilience, and presenting concerns related to climate

impacts. During stakeholder engagement that included agricultural representatives, concerns were raised regarding the challenges of being in agriculture in a high-cost area like Sonoma County. Based on these discussions, it was clear that grasslands represent an opportunity to increase climate benefits, are at risk from climate change, and are an important land type and land use in retaining agricultural uses and limiting the shift of these lands to high-intensity uses.

If managed for climate benefits, grasslands can provide the county with a range of benefits. The climate benefits of ecologically managed grasslands include healthy soils, water retention and filtration, biodiversity, landscape mosaics and connectivity, wildlife and genetic corridors in response to climate hazards and climate change, and wildfire and flood risk reduction. As part of a larger, connected network of open spaces and ecosystems, grasslands can improve the health of adjacent vegetation types and native species, and provide space and topographic variety to support adaptation to future climate. Additional benefits include retaining lands for agricultural purposes, supporting local farmers, and providing for jobs and food security within the county.

Grasslands and grazing lands managed using regenerative practices can sequester and store carbon above and below the ground, with the majority of carbon storage occuring belowground and in the soils. The carbon potential is sensitive to management strategies, and degraded grasslands often emit rather than sequester carbon. The role that grasslands can play in carbon sequestration and storage can be an important contributor to the County's overall carbon reduction goals. Restoring and managing these areas to return them to native grasslands can significantly increase their carbon potential because native grasslands provide perennial cover, have deep root systems, and increase water storage and filtration all significant factors for sequestration and storage potential (Ontl & Janowiak, 2017).

What? There are several projects in recommended in the Lands Strategy that are intended to advance the conservation and restoration native grasslands. These projects include Climate-Resilient Rangeland Management Program, Carbon Banking and Carbon Sequestration Planning, and Support for Regenerative Agricultural Practices. For more detail on these projects, please see Appendix A: Project Concepts.



Dickson Ranch, Sonoma County.

Who? The County should take the lead to develop a program or provide resources and support to existing programs designed to manage grasslands for climate resilience, biodiversity, and ecological health. Partners in this effort include Ag + Open Space, Sonoma's RCDs, and Regional Parks as it relates to management and restoration potential on their lands. For more detail on the implementation and funding recommendations, please see Chapter 6: Planning, Design, and Implementation.

DEVELOP PARTNERSHIPS TO INCREASE CLIMATE RESILIENCE

Why? While the County must take a leadership role in advancing this Lands Strategy, it will require actions from a range of agencies, organizations, private businesses, private landowners, farmers, grazers, agricultural organizations, community organizations, and Native American tribes. Particpants in the engagement for the Lands Strategy made it clear that there is widespread interest and concern regarding the climate resilience benefits and risks to that natural and working lands. A large number of organizations are already working on these issues at smaller geographic scales, or related to a particular climate hazard or focused on a specific issue. Bringing these organizations together for the purposes of developing this Lands Strategy demonstrated the potential power that ongoing partnerships could have on advancing projects and programs out of the strategy, engaging in ongoing consultatation with Native American tribes on climate resilience issues and priorities, and designing and convening a standing Lands Strategy working group.

What? There are several initiatives and processes the Lands Strategy recommends to advance projects, increase capacity, build trust, and share the benefits and responsibilities of taking action to build climate resilience of the natural and working lands to benefit the entire county. The recommended projects include Create Sonoma Climate Resilient Lands Strategy Working Group, Initiate Ongoing Climate Resilience Consultation with Native American Tribes, and Develop and Implement a Strategic Vision. For details on these projects, please see Appendix A: Project Concepts.



Volunteers at Saddle Mountain Open Space Preserve, Sonoma County.

Who? The County's Climate Action and Resiliency Division and Ag + Open Space should work together to advance the partnerships described above. One consistent theme from input received by the TAC, IAG, and other stakeholders was the lack of coordination and capacity to advance climate resilience in Sanoma County. Establishing these partnerships will help build that coordination and capacity, advance the scale of action necessary to reduce the risks to the County and its natural and working lands, and realize the potential benefits from these lands. Please see Chapter 6: Planning, Design, and Implementation for recommendations on implementation and funding for this effort.

INCREASE AND CONNECT CONSERVED LANDS

Why? While focusing on specific types of ecosystems is important, given their unique climate resilience potential, it is also critical to expand the size of conserved lands, increase the connections between these lands, and reduce the current fragmented nature of Sonoma County's conserved areas. Engagement with the TAC and IAG, as well as other stakeholders, identified the need for increased connections, larger conservation areas, and space for climate adaptation and migration. These issues are reflected in the indicators recommended during the engagement for the Lands Strategy, which can be found in Chapter 6: Planning, Design, and Implementation.

Large areas of conservation provide a number of benefits, including a broader range of management strategies that are not limited by adjacent land uses, buffers and zones for species to migrate and adapt as climate changes, fewer non-climate stressors and shocks that usually lessen climate resilience and adaptability, and a range of topographic, climatic, and biologic conditions that also support the adaptation and preservation of native species. For example, as sea levels rise, wetlands will need space to move inland and to higher ground to prevent being permanently innundated by high water. Riparian corridors and streams can better provide for native species when they have wide, forested buffers that reduce erosion, keep the waters cool, and resist floods and fire. Non-climate stressors on these systems— such as urban and pesticide runoff from adjacent land uses and encroaching land uses that limit management strategies needed to respond to climate change—can result in more significant effects from climate change. By increasing the size of conserved lands, connecting management practices across different jurisdictions and owners, and adding corridors between fragmented lands, Sonoma County can acheive the scale of change necessary to improving climate resilience through its natural and working lands.

What? To realize the climate resilience potential from its natural and working lands, the County will need to prioritize conservation, mangement, and restoration actions based on climate benefits and climate risks. Historically, the County has used conservation easements and conservation actions to reduce development in agricultural and rural areas and for preserving ecosystems and habitat. While these actions will remain important to the County, it is also important to add a climate lens to conservation, management, and restoration projects and efforts from this point on. With both significant potential and significant risk associated with these decisions, and large-scale actions necessary, climate resilience

should be one of the most important factors guiding these decisions. This Lands Strategy has specfic project recommendations to advance conservation for the purposes of climate resilience, including Climate Smart Land Conservation, Strategic Land Aquistion, Carbon Banking and Carbon Sequestration Planning, Conserve and Restore Areas for Biodiversity, and Conserve and Restore Headlands, Coasts, and Baylands. For further details, please see Appendix A: Project Concepts.



Protected Farmland in Sonoma County.

Who? The County should work with strategic partners to advance this large-scale action, including Ag + Open Space, Sonoma Water, Regional Parks, large landowners and private businesses, and Native American tribes. For details on implementation and funding, please see Chapter 6: Planning, Design, and Implementation.

MAKE SONOMA COUNTY A SPONGE

Why? Sonoma County's Baylands, coastal areas, and rivers and streams provide a range of climateresilient benefits throughout the entire county. Members of the TAC and the IAG, as well as those who participated stakeholder engagement for the Lands Strategy, consistently brought up the importance of aquatic areas and healthy soils. The critical nature of Sonoma's water resources was also clear when reviewing documents such as Ag + Open Space's Vital Lands Initiative and Sonoma Water's Climate Adaptation Plan.

The climate-resilient benefits provided by aquatic ecosystems such as wetlands, rivers, and streams include the ability to capture and store water in the ecosystem, releasing it slowly to rivers, streams, and adjacent soils (Madgwick, 2022). Aquatic habitats can also provide cooling of 1 to 3 degrees Fahrenheit during the summer heat (Zhang et al., 2022). Healthy wetlands and healthy headlands can also work in tandem to reduce flood risks, erosion, and runoff, providing enough space and connectivity throughout the watershed to reduce overtopping and erosive forces. These watershed systems can also serve as firebreaks if the riparian corridor is wide enough, healthy soils are present, native vegetation is present, and the vegetation is dense. Wetlands and coastal habitats can also one of the most adaptable land types and, if provided the space, topographic, and hydrologic conditions, will shift and move to areas where they are better able to adapt and persist. In addition to these climate benefits, wetlands and aquatic habitats host incredible biodiversity and provide support for all adjacent vegetation types. Conserving, managing, and restoring the county's aquatic habitats, including its Baylands, coasts, rivers, and streams, will be critical if Sonoma County is to increase its climate resilience, provide for adaptation, and reduce climate risks.

Healthy wetlands and aquatic habitats also provide the most carbon sequestration and storage per acre of any ecosystem type, including forests, storing 33% of the world's carbon (Valach et al., 2021).

What? This Lands Strategy includes projects that would advance the conservation and restoration of headlands, coastal areas, and Baylands. These projects include Nature-Based Approaches to Shoreline Management, Design and Planning for Flood Resilience, Tidal Marsh Habitat Opportunities, and Conserve and Restore Headlands, Coasts, and Baylands. Please see Appendix A: Project Concepts for more details on these projects.



Laguna de Santa Rosa, Sonoma County.

Who? Sonoma Water should partner with Ag + Open Space and the other land trust organizations to coordinate action to ensure high-priority aquatic areas and soil conservation and restoration efforts can find the funding and support necessary for implementation. Please see Chapter 6: Project Planning, Design, and Implementation for more detailed recommendations on implementation and funding for aquatic areas and soils projects.

SUPPORT AND INCREASE REGENERATIVE AGRICULTURAL PRACTICES

Why? Agricultural uses can provide signficant climate resilience benefits to the County if managed with that purpose. Croplands and vineyards make up approximately 22% of Sonoma County's lands, providing opportunity at a scale that could make a difference in the County's ability to adapt to climate change, reduce risks, and sequester and store carbon at a meaningful scale. If managed to enhance climate resilience, croplands and vineyards hold an important place on the continuum of natural to working lands and can provide many critical climate benefits. Croplands and vineyards are also important to prioritize due



Mustard Cover Crop.

to their role as sources of employment, cultural resource, food suppliers, and a critical economic engine for the County. During the engagement for the Lands Strategy, many members of the TAC and IAG, as well as stakeholders representing agricultural interests, expressed a need to prioritize managing croplands and vineyards and to consider the climate impacts on small farmers and farmworkers. These concerns are reflected in the indicators that were developed for the Lands Strategy, which are located in Chapter 6: Planning, Design, and Implementation.

Regenerative agricultural practices applied to croplands and vineyards would provide significant climate resilience benefits to soils, reduce water usage, improve water quality, protect and restore native species and aquatic areas, provide for wildlife and genetic corridors, protect and restore riparian corridores, protect food security, and serve as a buffer from other hazards such as flooding, wildfire, and heat. Such practices would also eliminate or reduce some non-climate stressors such as pesticides, erosion, and runoff.

Regenerative agricultural practices also provide tools for agricultural lands to increase carbon sequestration and storage. While traditional agricultural practices are carbon-emitting, regenerative practices that reduce soil disturbance, provide for perenial ground cover and a diversity of crops, and protect and restore native species and habitats can store and sequester carbon at potentially significant rates (Health Care Without Harm, 2020).

What? While there are significant climate benefits associated with regenerative agricultural practices, many farmers and vintners lack the resources, information, or incentive to shift away from more traditional agricultural practices. While the County already has programs and support for these practices, as well as the opportunity for peer-to-peer learning and for scaling up existing programs, the scale of change necessary will require additional resources and support. Projects recommended by the Lands

Strategy to advance action on supporting and increasing regenerative agricultural practices include Climate-Resilient Agricultural Program, Carbon Banking and Carbon Sequestration Planning, Climate Smart Land Conservation, and Climate-Resilient Rangeland Management Program. For more details on these projects, please see Appendix A: Project Concepts.

Who? The County, Ag + Open Space, and the RCDs should work together to scale up existing programs, identify additional resources and support to fill gaps, and evaluate the need to develop one countywide, robust program to support this shift in practice. For recommendations on implementation and funding for this action, please see Chapter 6: Planning, Design, and Implementation.